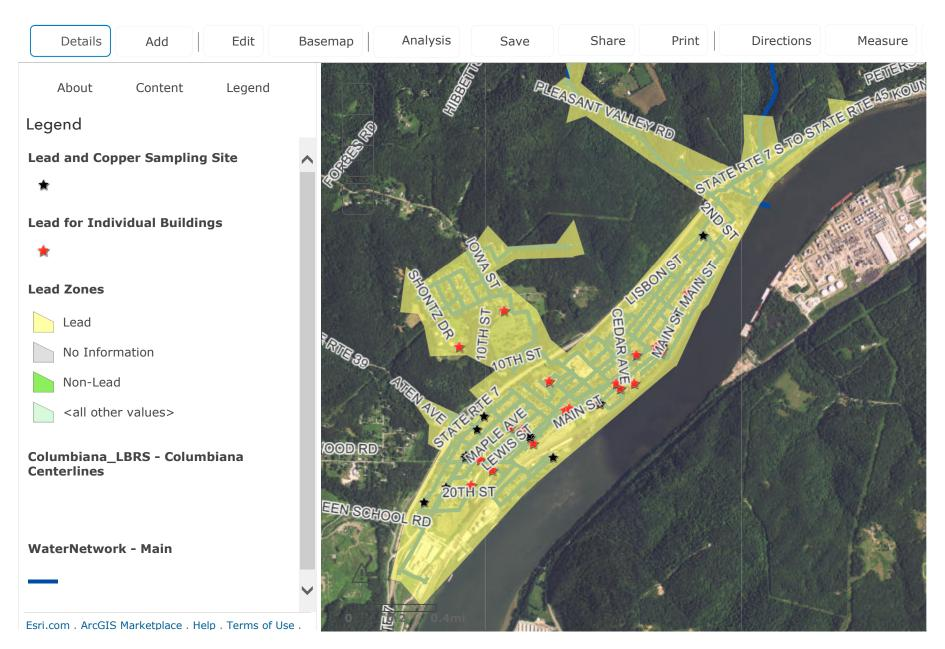
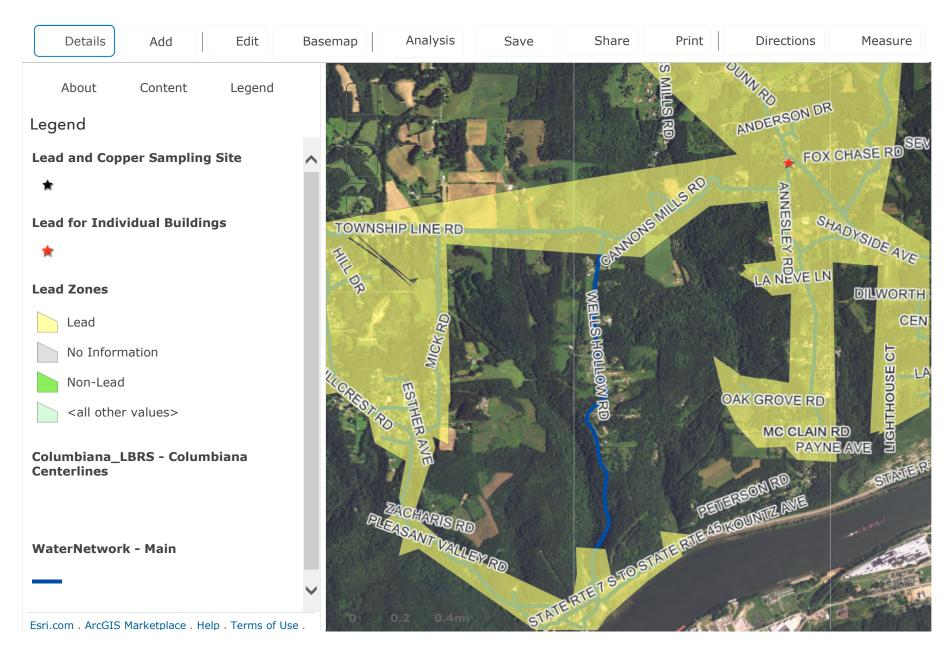
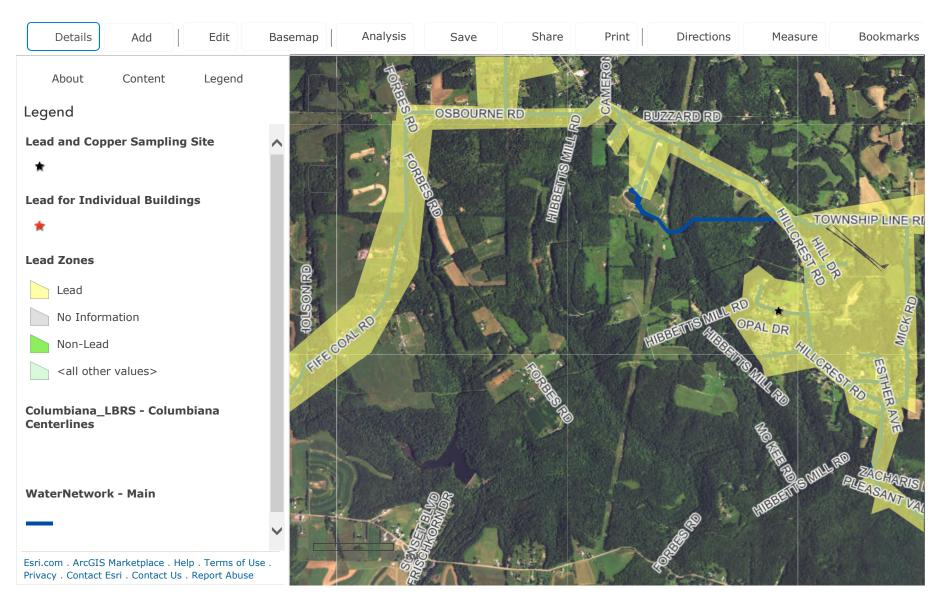
Home - Lead Features Map



Home - Lead Features Map



Home - Lead Features Map



New

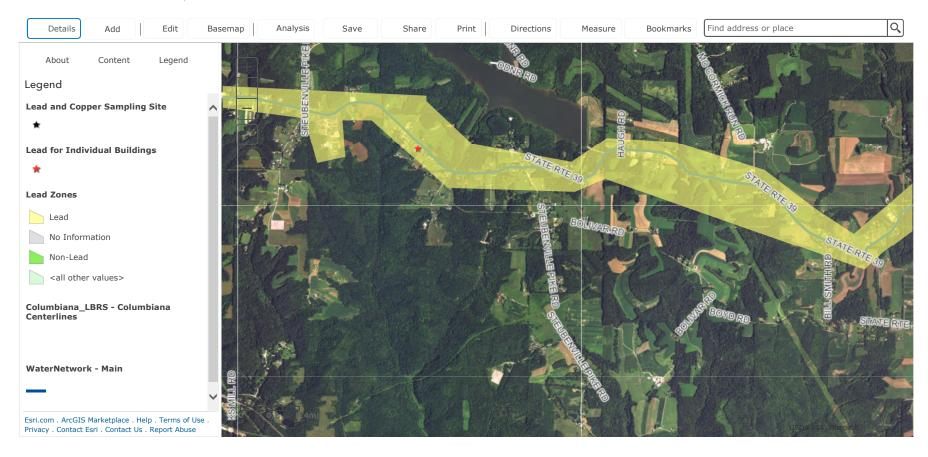
Home - Lead Features Map

New Map 🔻 Create Presentation 🕅 Marcus 🔻

Details Add Edit	Basemap Analysis	Save Share	Print Directions	Measure Book	Kmarks Find address or place	Q
About Content Legend			MER		No	AND
Legend		S OSBO	URNE RD	UZZARD RD		S
Lead and Copper Sampling Site		To Pone		T	SC L	
Lead for Individual Buildings	A REAL	3.			TOWNSHIP LINE RD	Supors mu
* Lead Zones		E COAL PO	是村村子			2 Court
Lead		EFE	R Mar	SMILLED PARSHAL		Men
No Information		OALRO	HIBBENN	OPAL DE	1 ST	HOU
Non-Lead	all all		1	States and a	ATTACK BERT	LOW RD
Columbiana_LBRS - Columbiana Centerlines	STATE RTE 39	L.	- AR	Harman		
WaterNetwork - Main	EOYDIRD		TENTIN STE	NT SAN	Se study a strend and ad	TATE RTET STOSIATE
Esri.com . ArcGIS Marketplace . Help . Terms of U Privacy . Contact Esri . Contact Us . Report Abuse		VATA		R. A.	USDA P	A, Microsoft

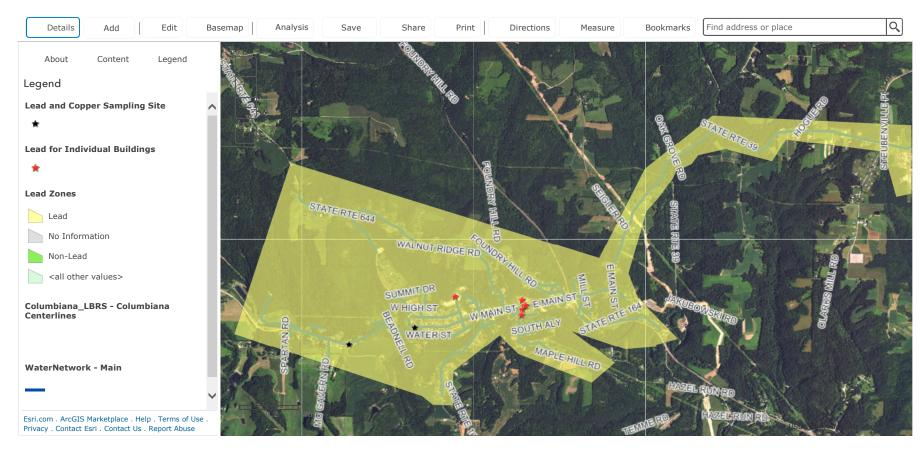
Home ▼ Lead Features Map

New Map▼ Create Presentation III Marcus▼



Home ▼ Lead Features Map

New Map 🔹 Create Presentation 🕅 Marcus 🖛



Home - Lead Features Map

New Map 🔻 Create Presentation 🕅 Marcus 🔻

Details Add Edit	Basemap Analysis	Save S	hare Print	Directions	Measure Boo	kmarks Find	address or place	Q
About Content Legend	AMPRO	LONES	FIER .	5 11		CEKTO CEKTO	The A	Tar
Legend	CLENN RD		and a child	NARERO	RUCEVALE RD	DER	& TROTTER DR	
Lead and Copper Sampling Site	► 19905			Room		OFR		A Designed and the
*	100	STINTE	1 Bring			PO B	ouiae rad	
Lead for Individual Buildings	TORMA RD	ST LIVER R		The St Office		- 28	ghi - ghi	
*		US ROUTE SOL RD			SVALE STORIA			PLEASANTVIEW
Lead Zones		Sites	SIDEHILL R	D	SUN	3		
Lead	A.	1 3 1 A	EVILLE DR	What -	AND AND A	K	NAME.	
No Information	Escience Par	1- War and	Sh	ALLA LA		CRI	STUART RD	and the state
Non-Lead	CTG CTG	8	ST AND ST AND VALE ST VALE ST	SROUTE 30 PROVINE			- Contraction	
<all other="" values=""></all>		SERDE		UNCO PR				1 - AL
Columbiana_LBRS - Columbiana Centerlines	CAME	RONED VERY	THIRD ST	Sh Sh	GLAIRIAN	CHRIS	E	
WaterNetwork - Main	-		ANNEBLEV RD	NER OF STREET	A CAINS	T AGASTINAR	EST CEST OUNDEDVIC	Carlos Ca
Esri.com . ArcGIS Marketplace . Help . Terms of Use Privacy . Contact Esri . Contact Us . Report Abuse		OWNSHIP LINE RD	SHADYS OWENS RD	IDE ANS			Earthstar Ge	ographics

Home ▼ Lead Features Map

New Map 🔹 Create Presentation 🔲 Marcus 🖛

Details Add Edit	Basemap	Analysis	Save	Share	Print	Directions	Measure	Bookmarks	Find address or place	Q
Add Features		STAT	A DES	SUAUE KU	e 160 Likaly		AN F	The State	DYKE RI	THUS OF STREET
Lead and Copper Sampling Sites		ERITE		5.00	CU N	A AN	RA	St. M.	PPICE	DMAE RD
tead and	BLA	45		and the			64	C EENWOOD	CLARKSON RD P	ANCAKE CLARKSON R
Lead and Copper Sampling Sites	Di Ali	C F g	724	GREAM	RIDGERD			GIN		
Lead for Individual Buildings	- E	D ONE	CREAM	I RIDGE RD	2	SUUTER			CARLISLE RD	THE REAL
tead for Individual Buildings					E	Calena -	1 y			CASE OF
Lead Zones	Sec. 1	BLAG	0	San	ONR		RIDGERO	-	A MEANING R	OA REAL
Lead No Non-Lead Information		R R	2	STATE		的行為			STATE AND	Solo Maria
Main	a de la de	1 45 1		RIERS	BI STA	UCKEVIE	D	Con a la l	ST + ST	
Main	Re	Re		HIGH S	OUD STIN	RATE TT	GLENN RD		ATE PITE	NRERO
		ILAGK R		STATE RITE 5	ERITE		Y	77	BIRCHRD	Are offer
UNDO REDO MANAGE	Start H		En 19			TO	RMA RD	AST LIVERPOOL R		AND DO
Esri.com . ArcGIS Marketplace . Help . Terms of Privacy . Contact Esri . Contact Us . Report Abuse								ERPOOL R	Forths.	Geographic

Home ▼ Lead Features Map

New Map 🔹 Create Presentation 🔲 Marcus 🖛

