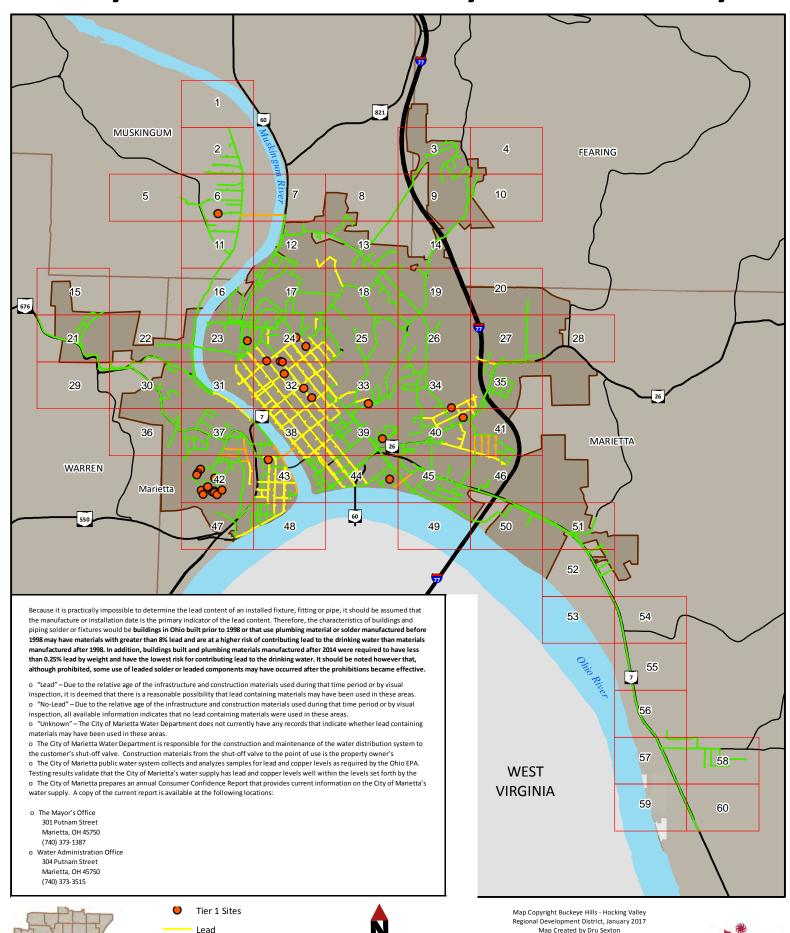
City of Marietta Water System Inventory



0.5

Miles

No-Lead

Unknown

1.5

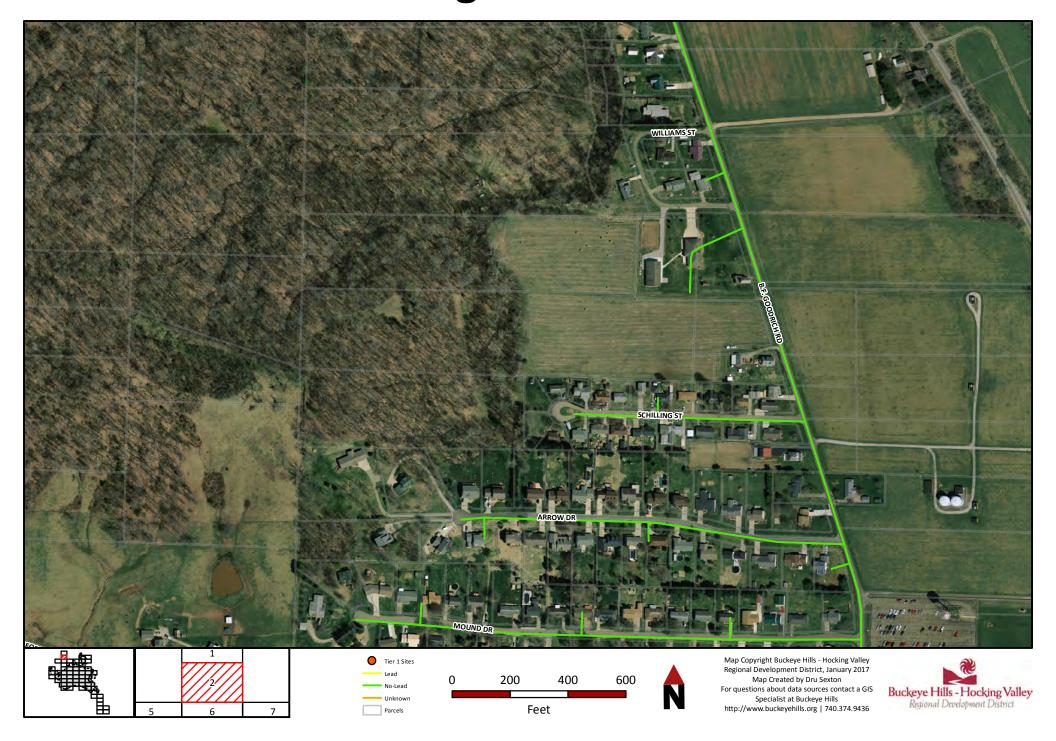
For questions about data sources contact a GIS

Specialist at Buckeye Hills http://www.buckeyehills.org | 740.374.9436

Page 1 of 60



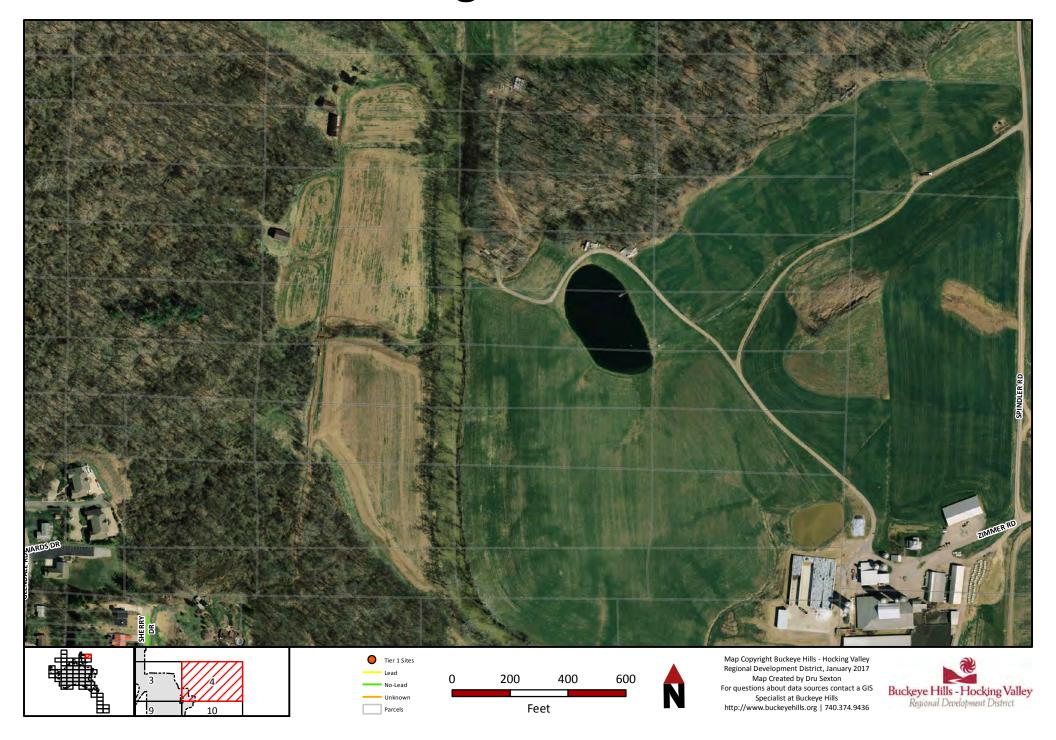
Page 2 of 60



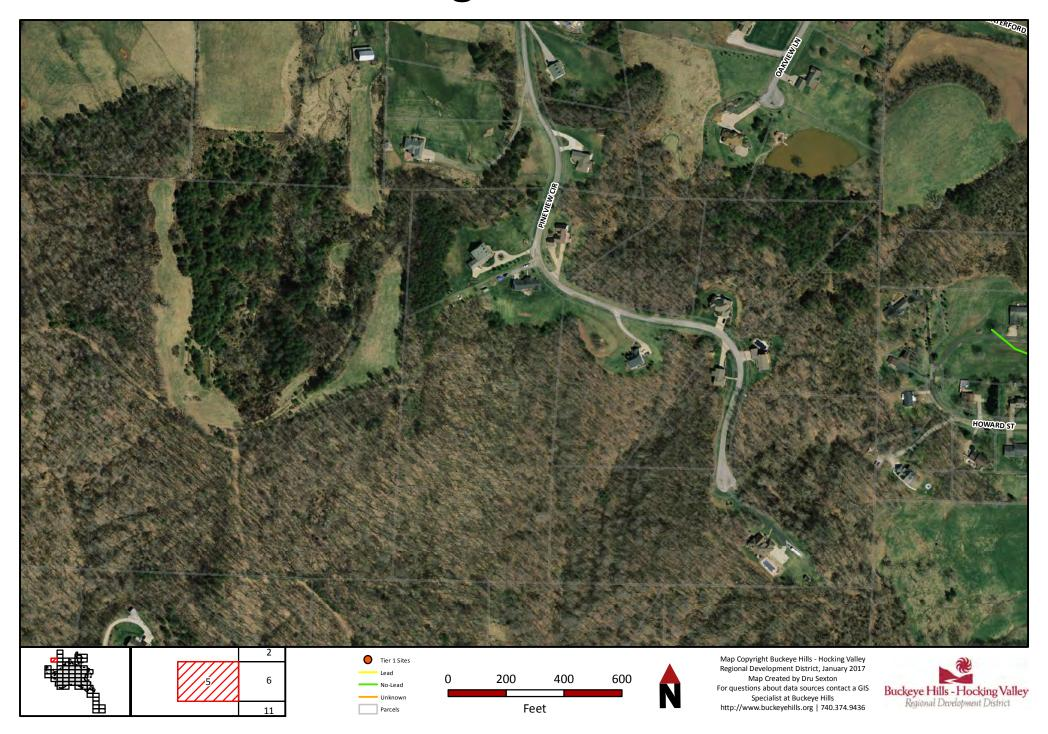
Page 3 of 60



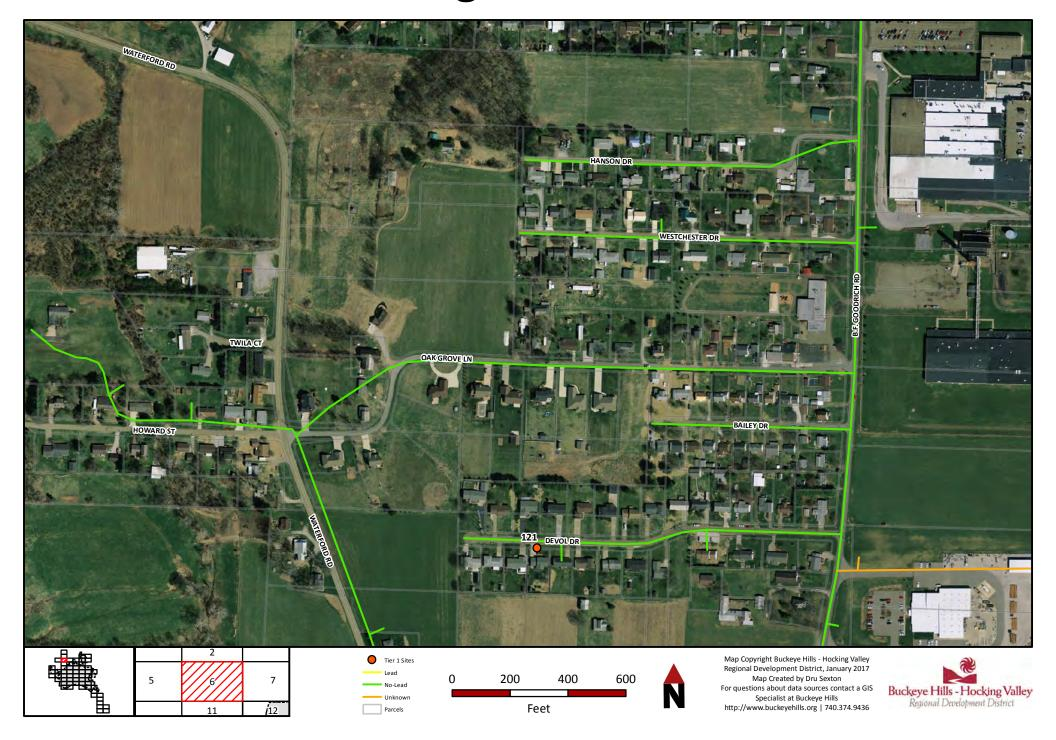
Page 4 of 60



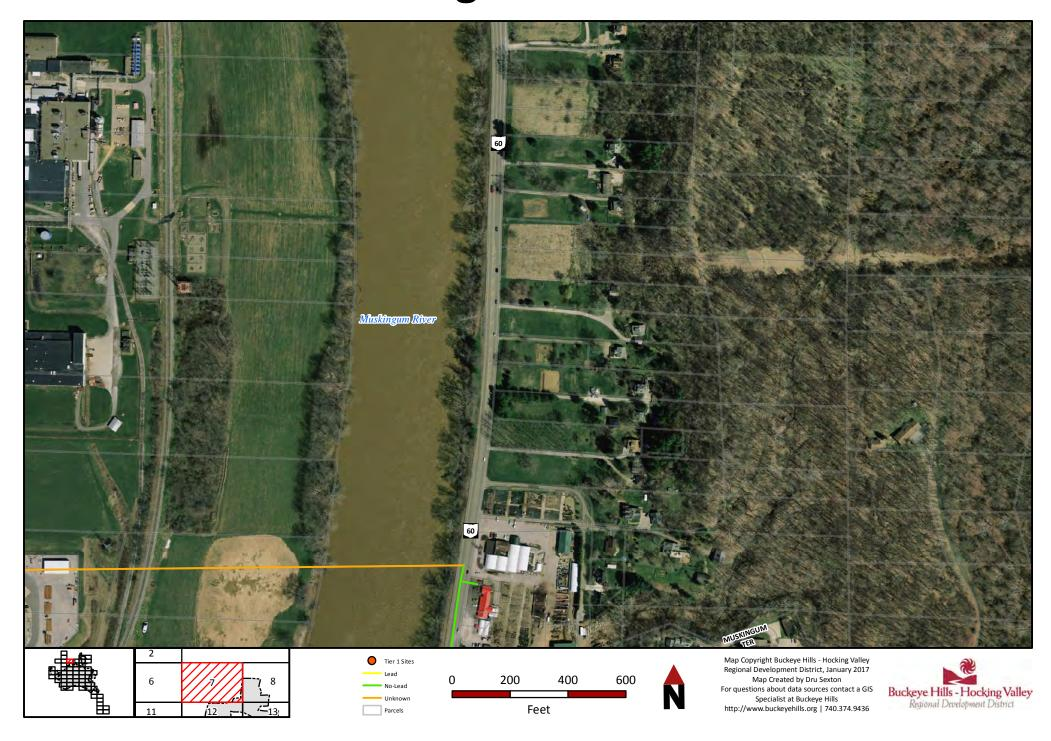
Page 5 of 60



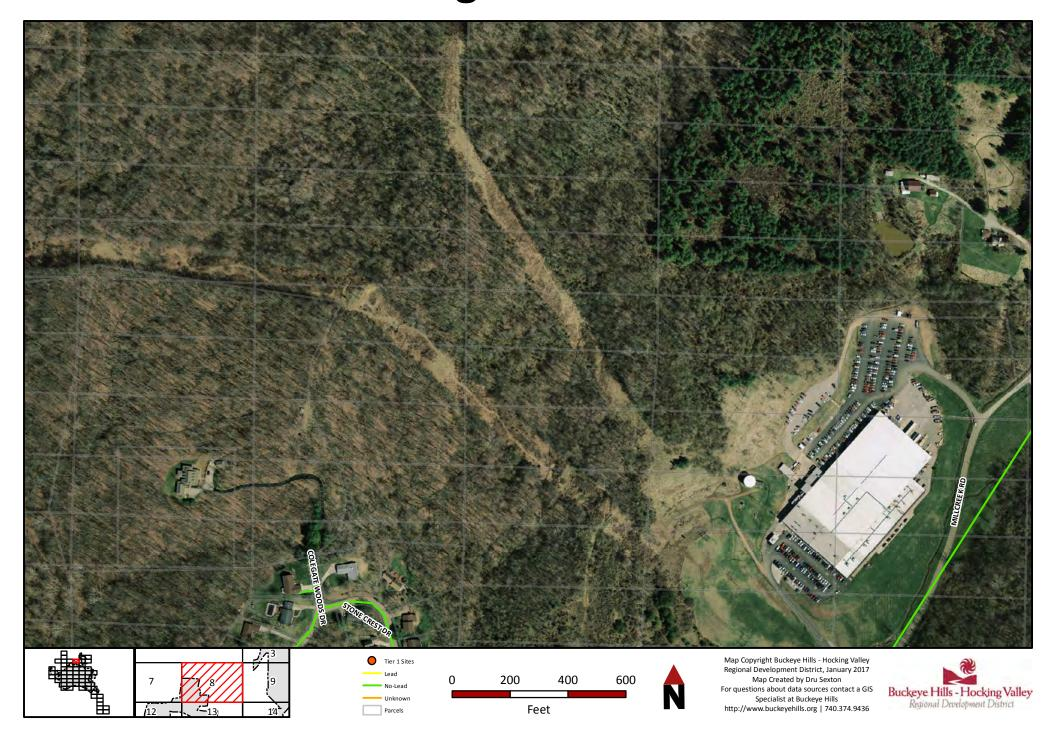
Page 6 of 60



Page 7 of 60



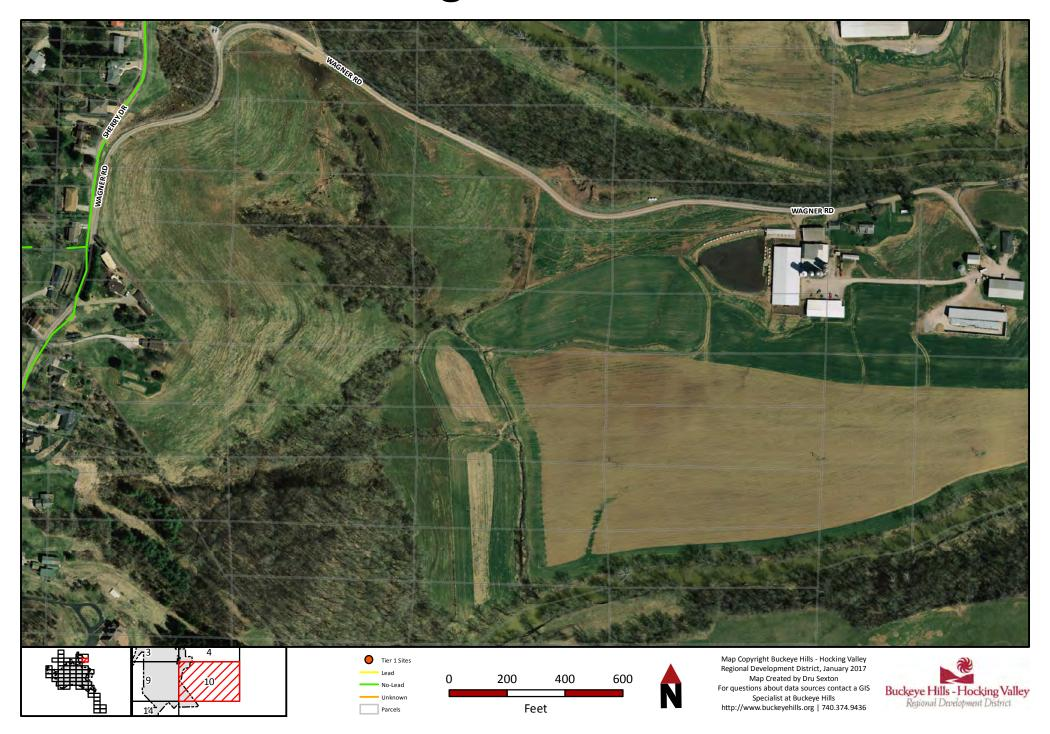
Page 8 of 60



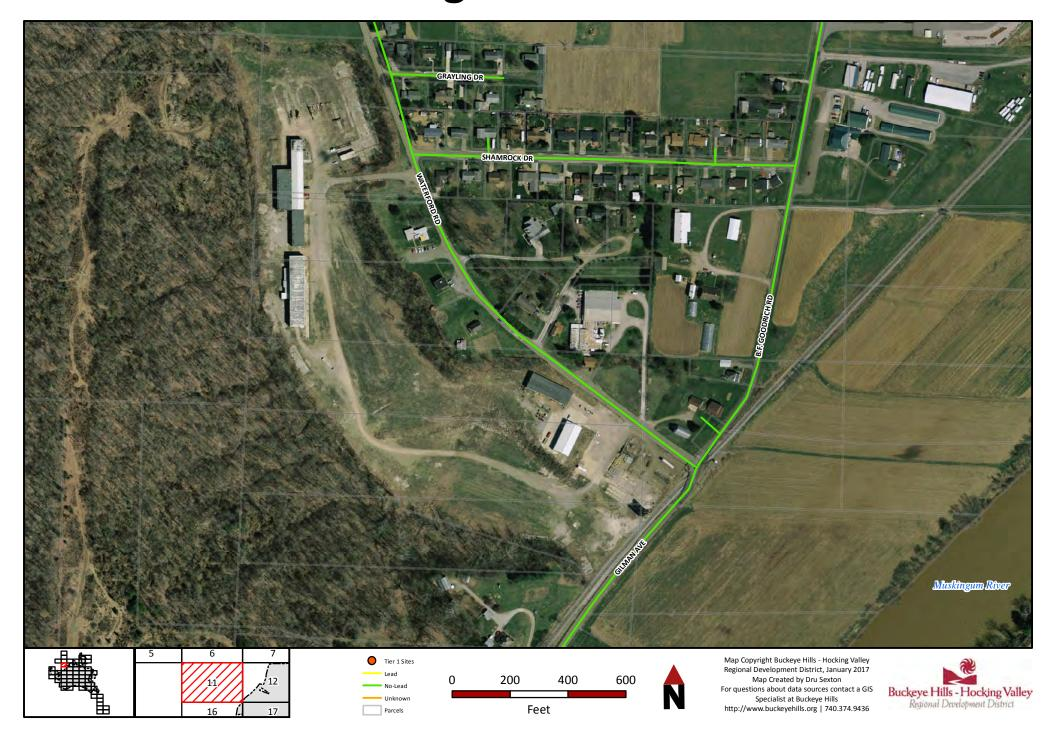
Page 9 of 60



Page 10 of 60



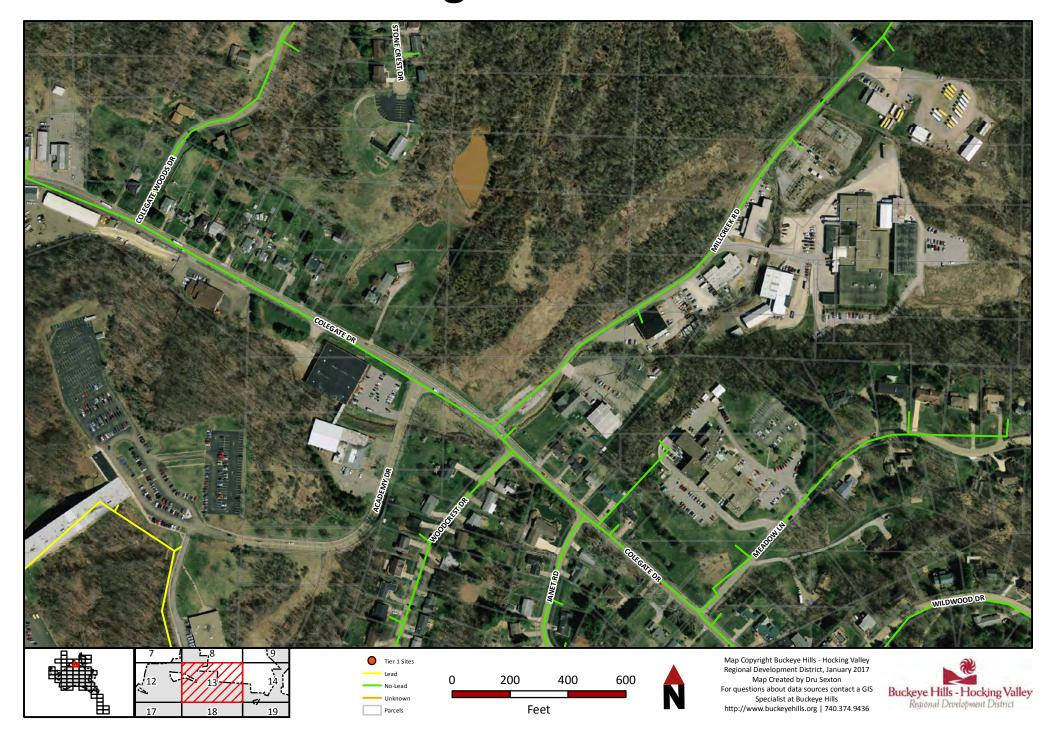
Page 11 of 60



Page 12 of 60



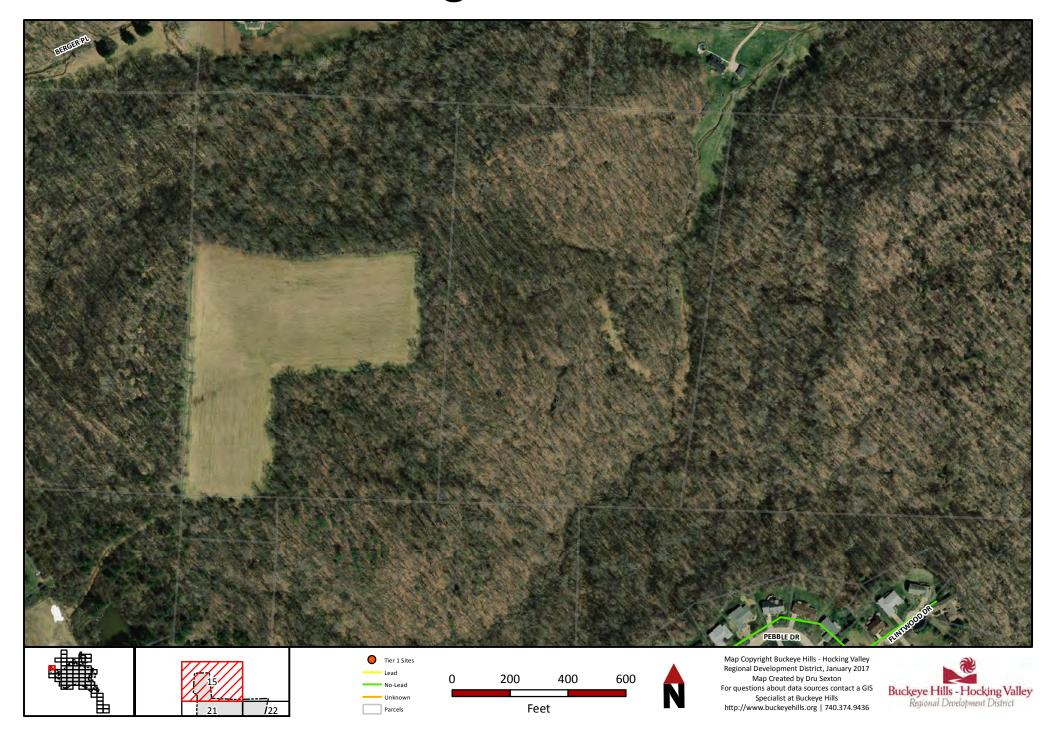
Page 13 of 60



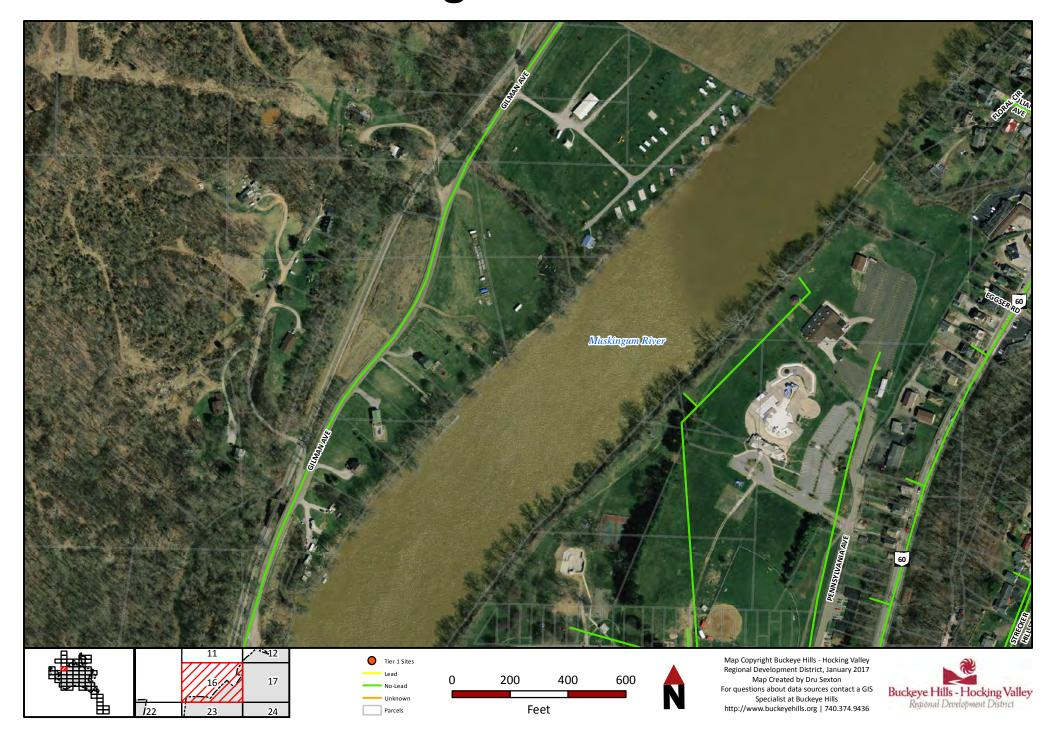
Page 14 of 60



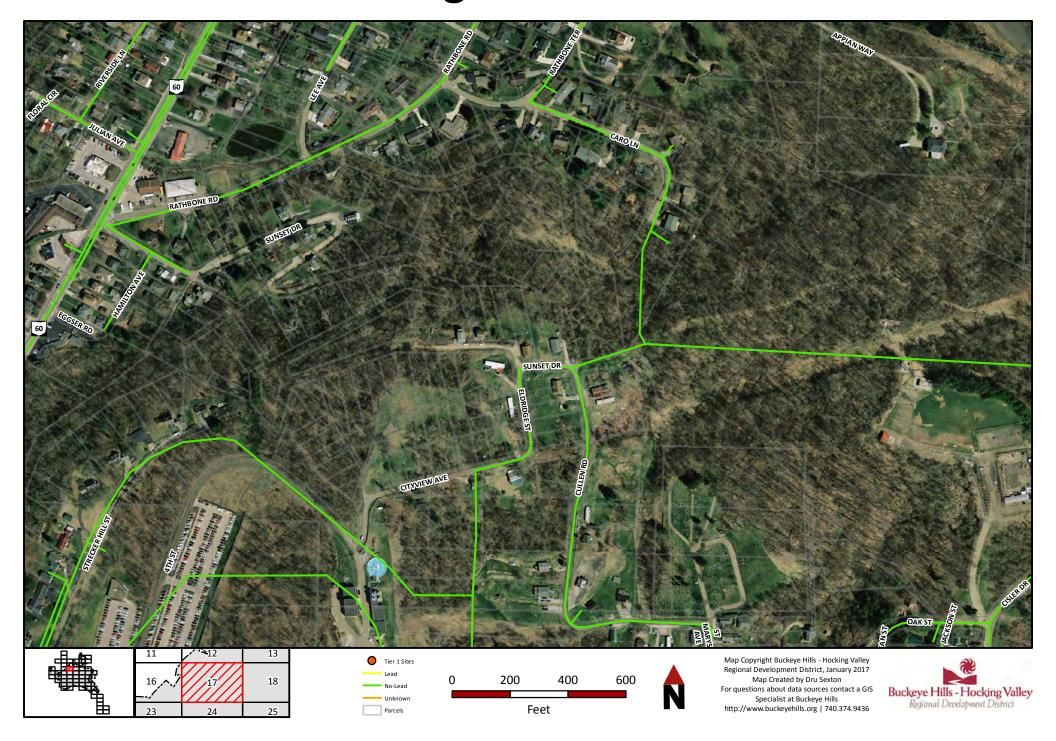
Page 15 of 60



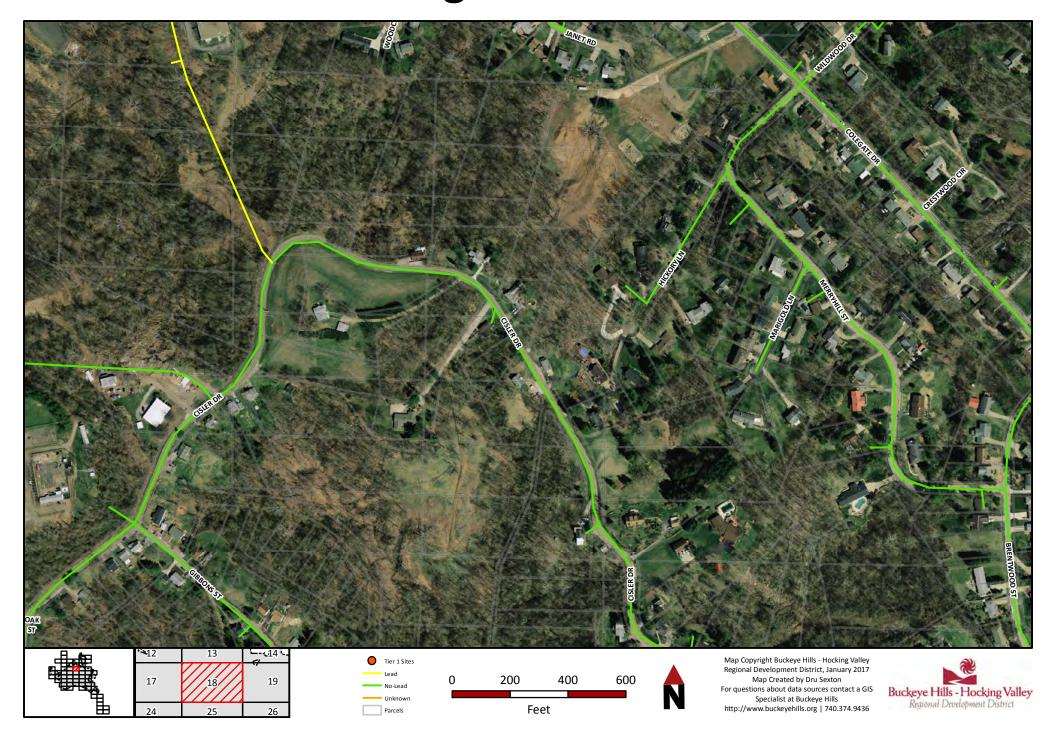
Page 16 of 60



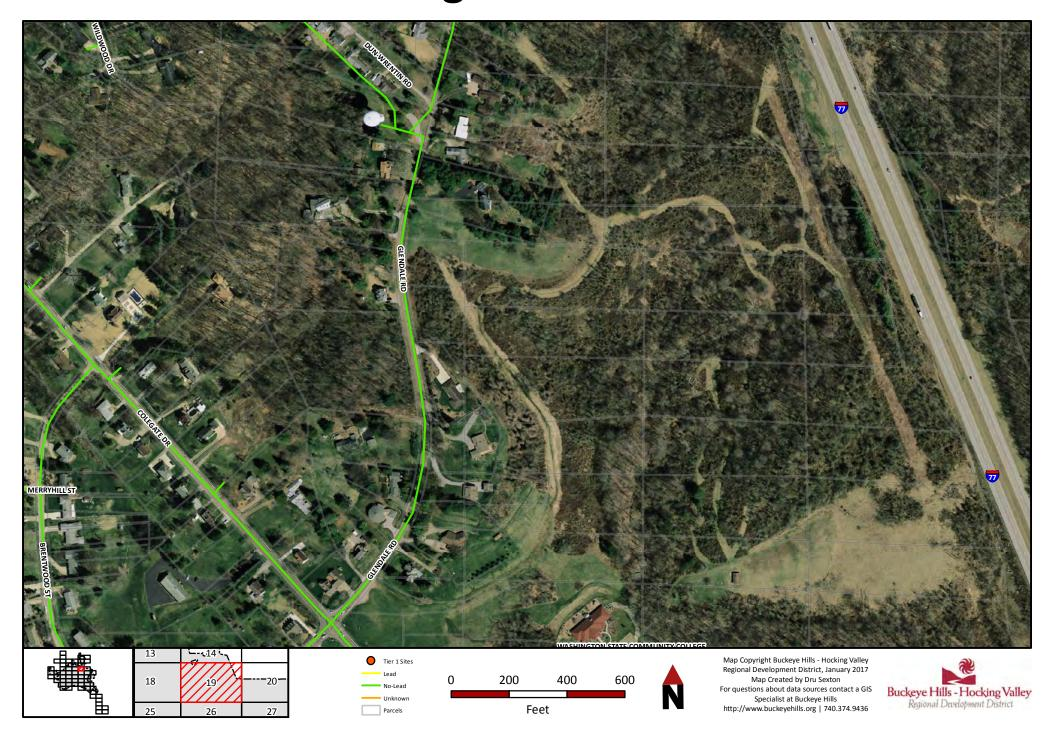
Page 17 of 60



Page 18 of 60



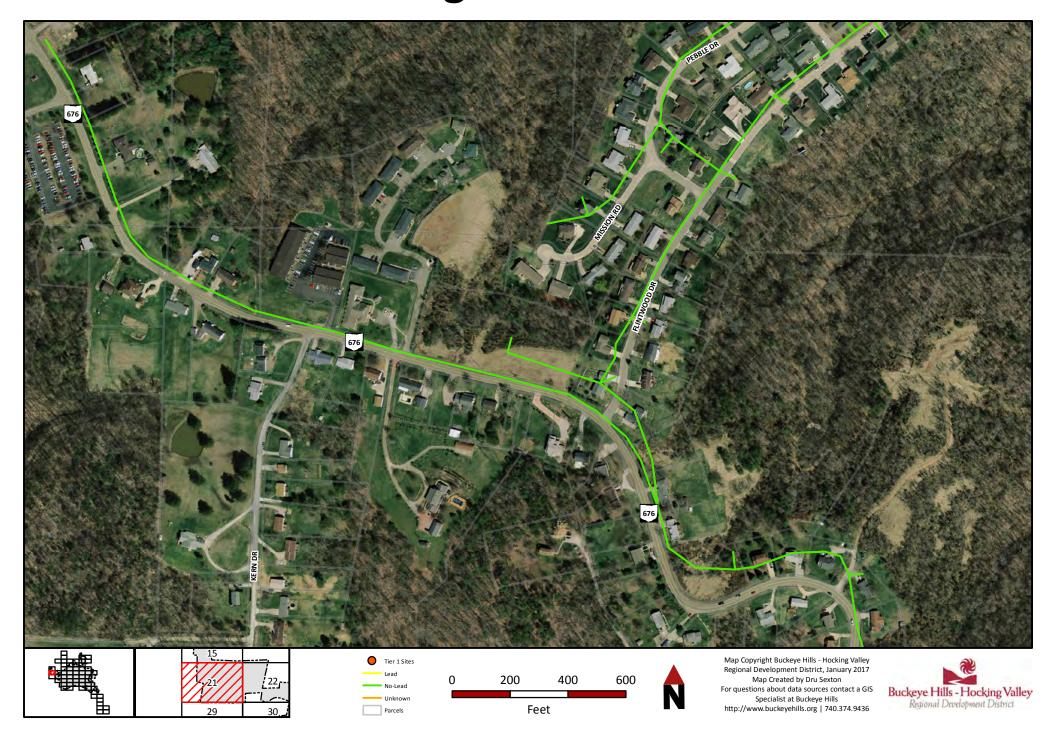
Page 19 of 60



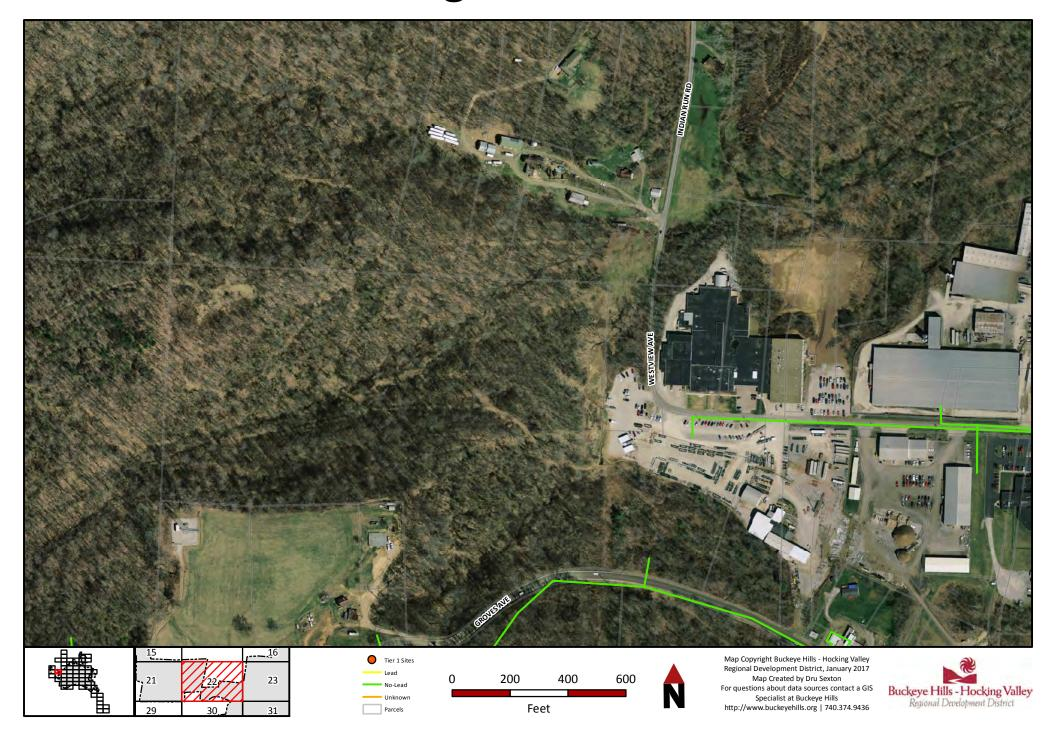
Page 20 of 60



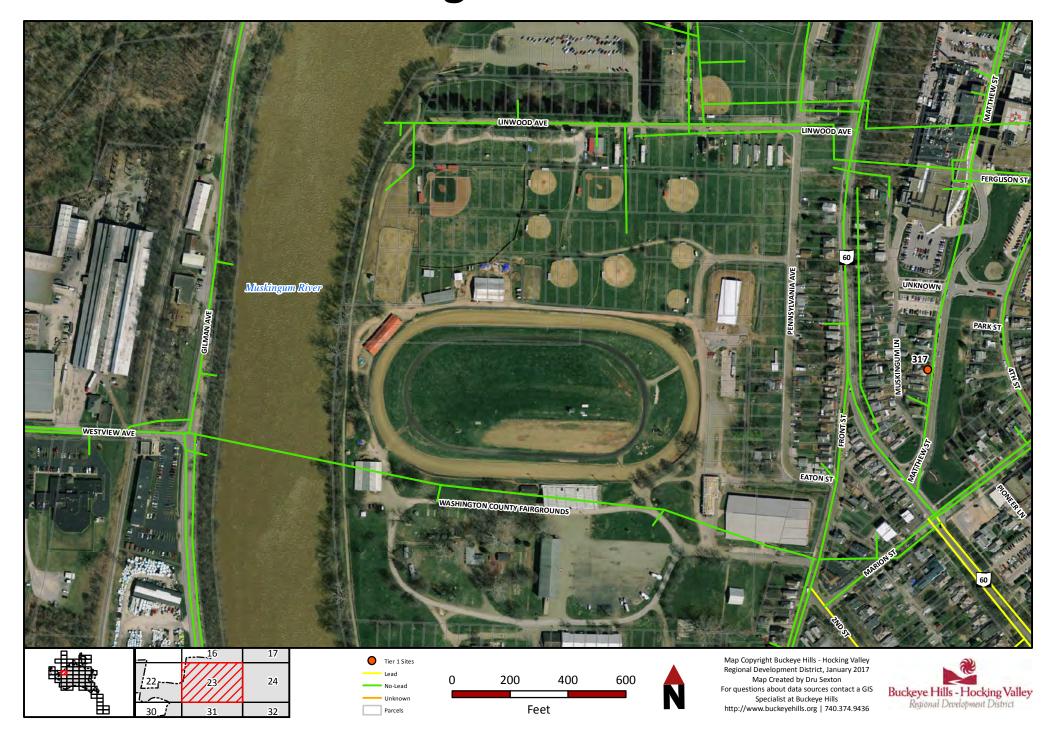
Page 21 of 60



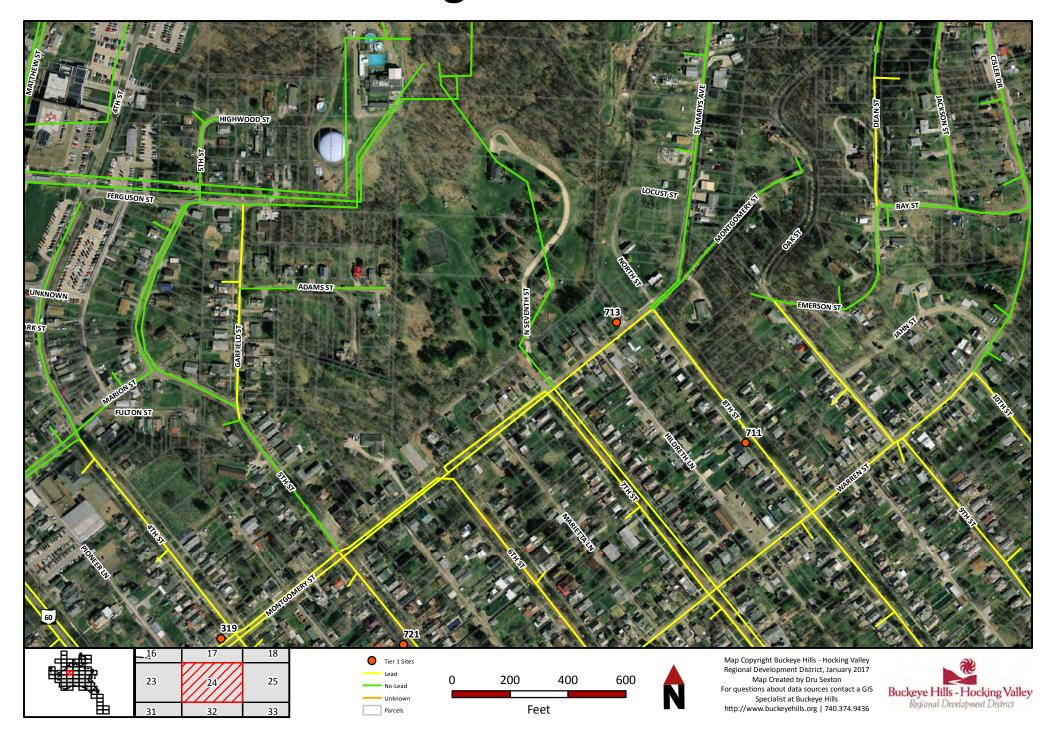
Page 22 of 60



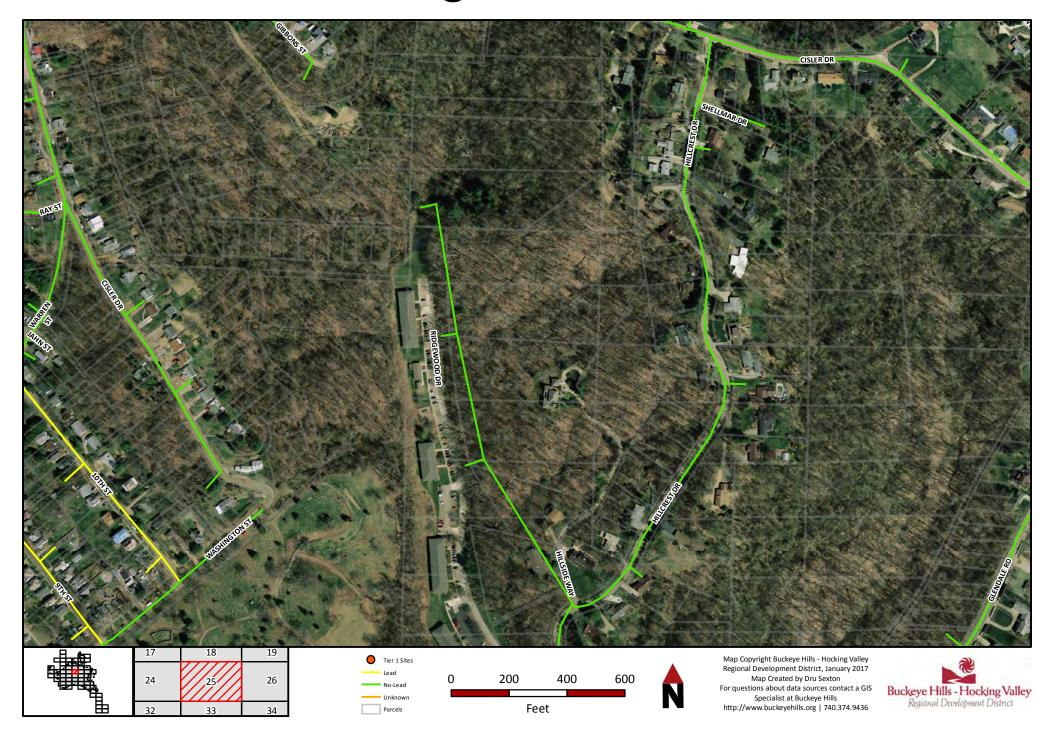
Page 23 of 60



Page 24 of 60



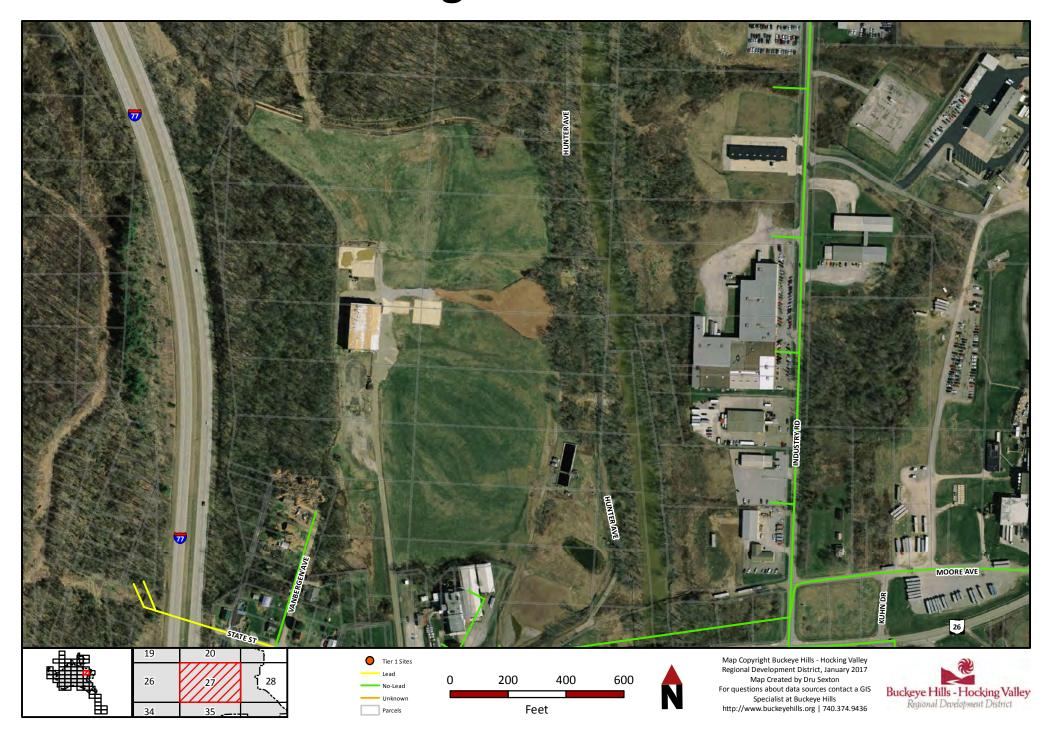
Page 25 of 60



Page 26 of 60



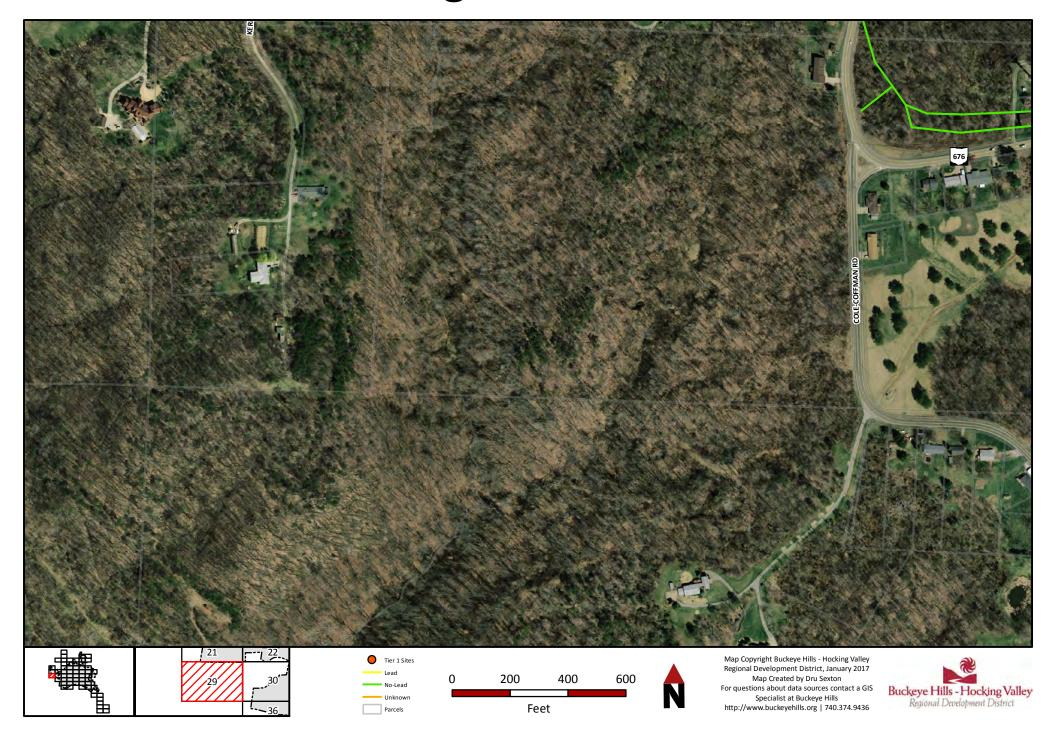
Page 27 of 60



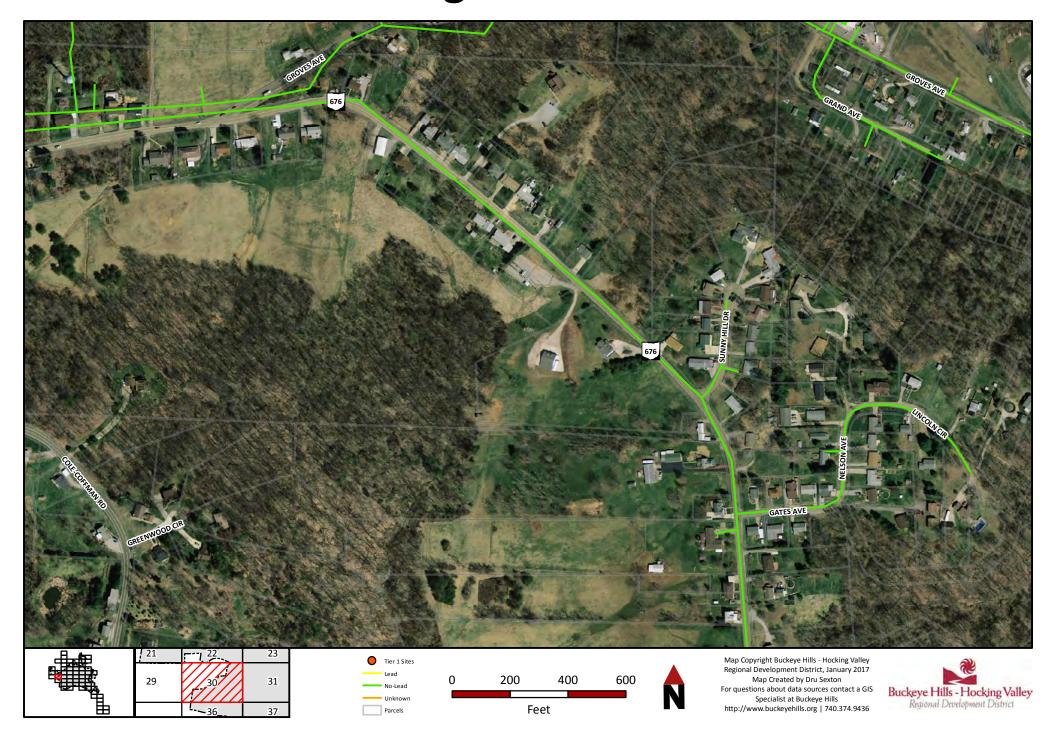
Page 28 of 60



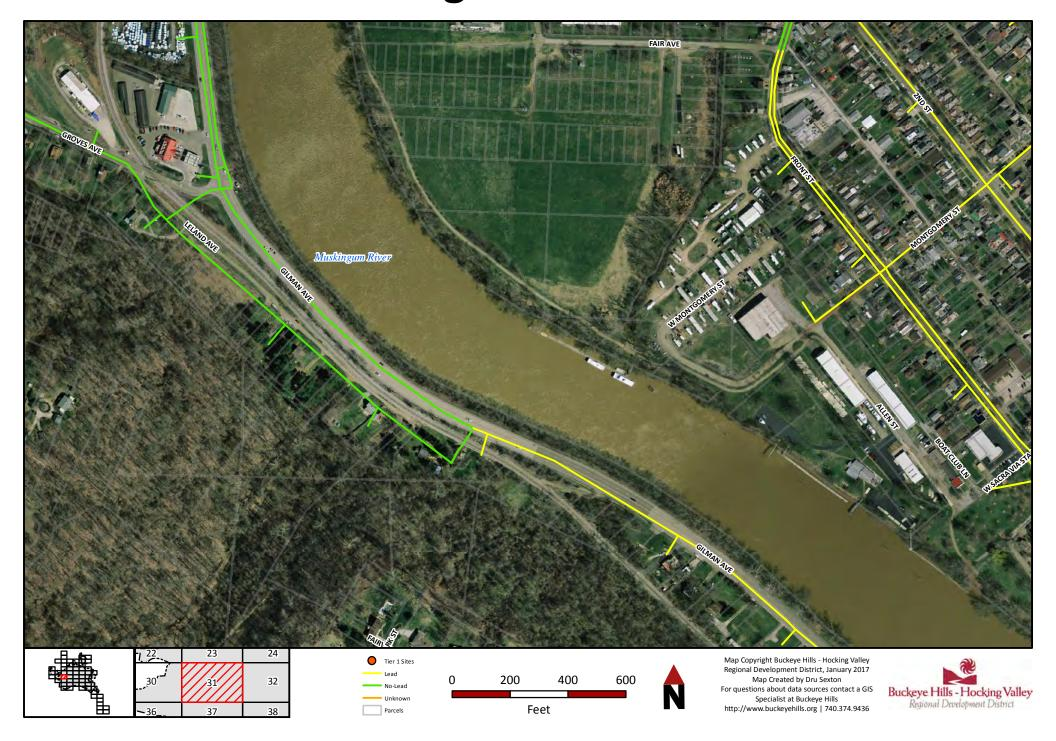
Page 29 of 60



Page 30 of 60



Page 31 of 60



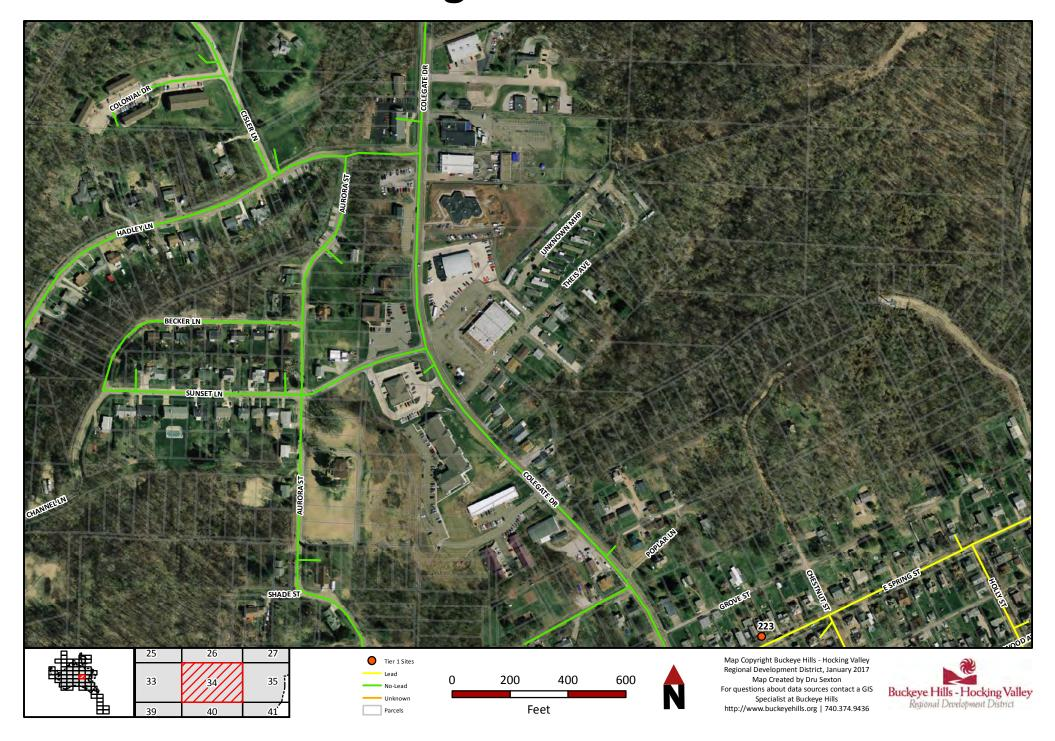
Page 32 of 60



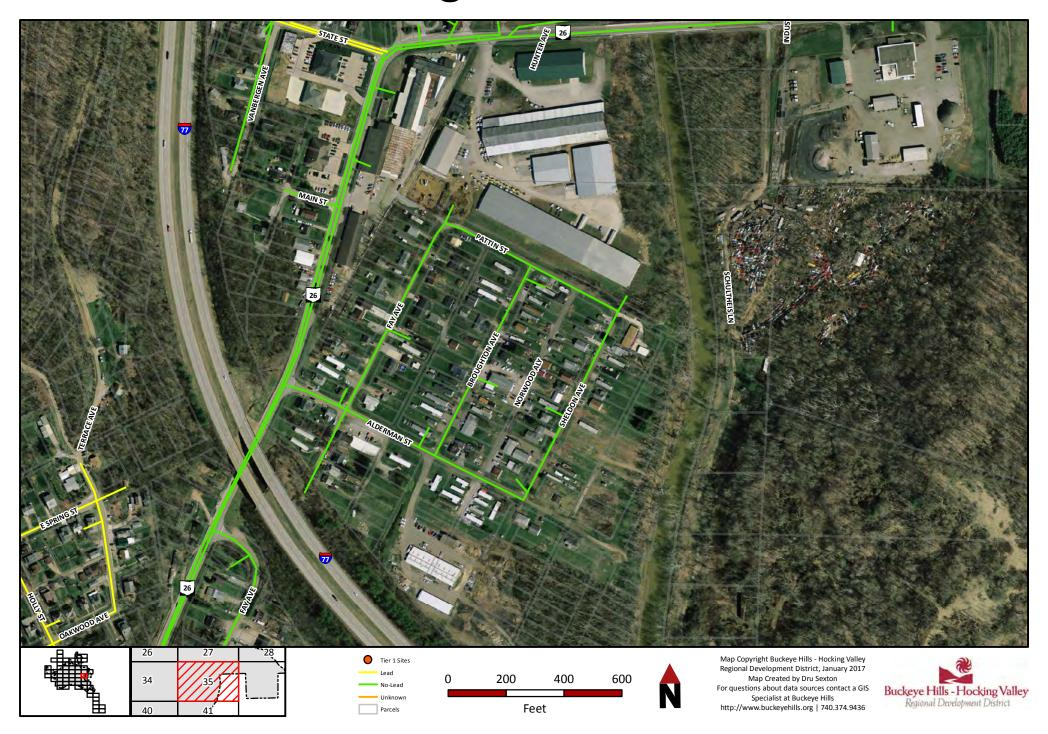
Page 33 of 60



Page 34 of 60



Page 35 of 60



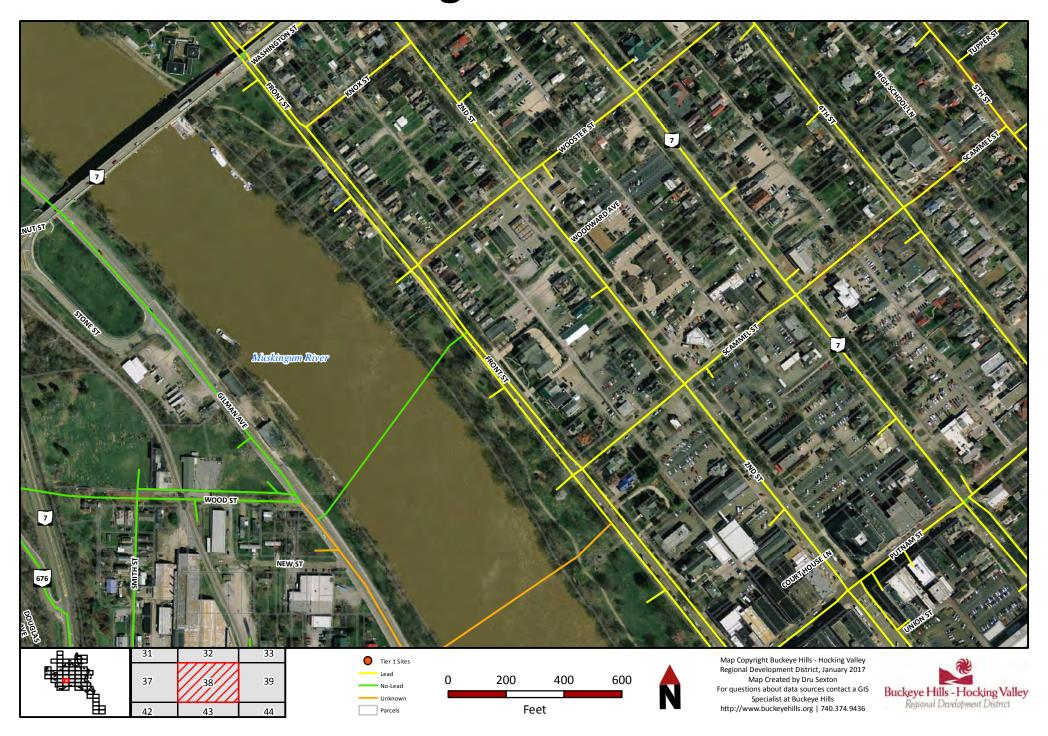
Page 36 of 60



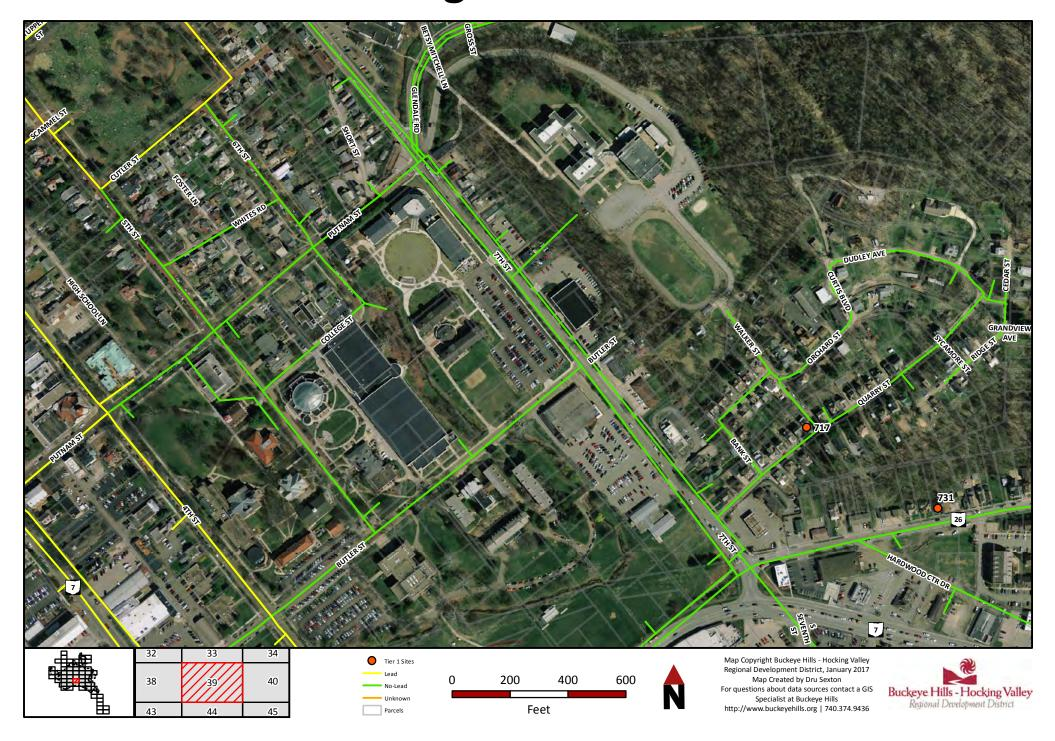
Page 37 of 60



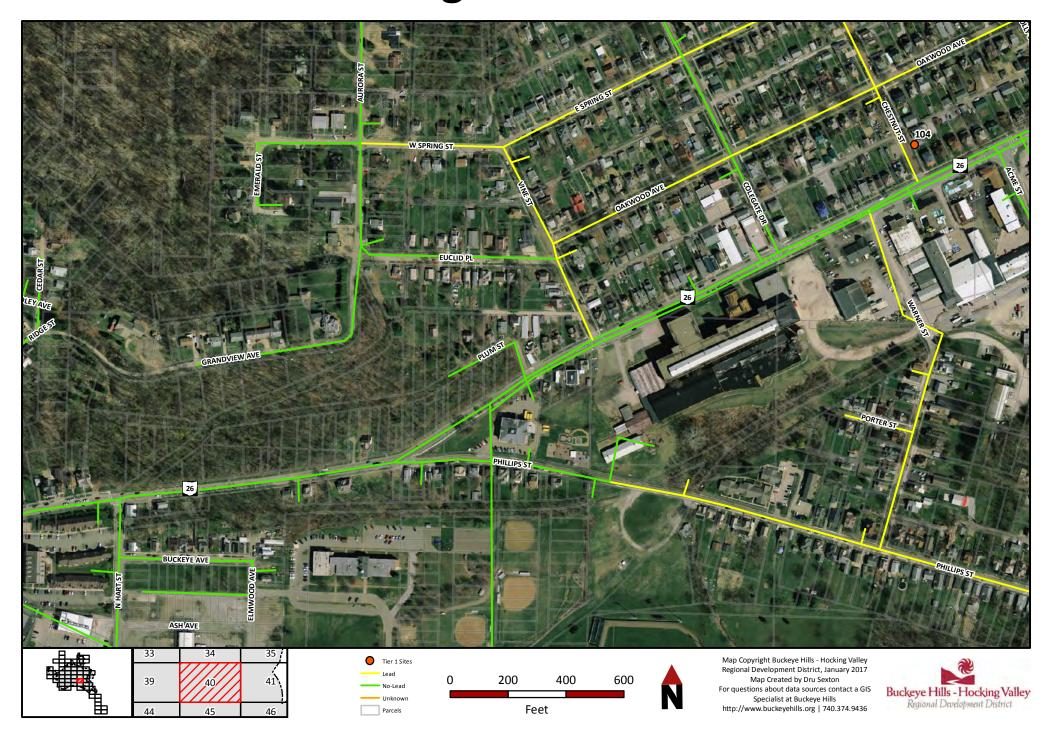
Page 38 of 60



Page 39 of 60



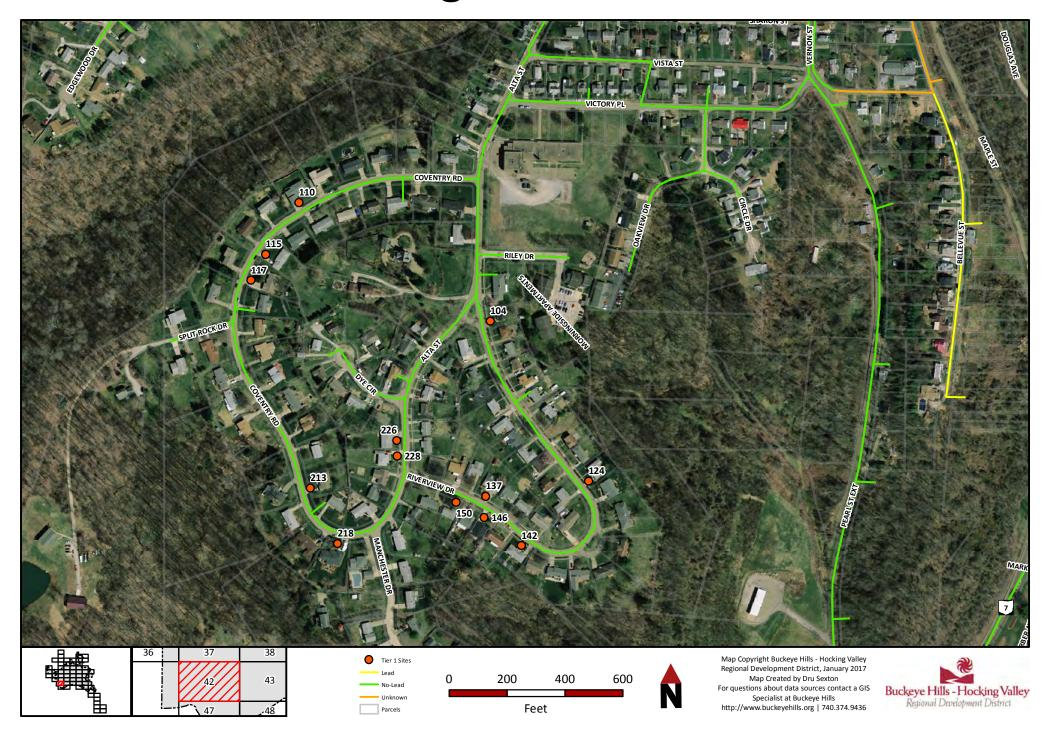
Page 40 of 60



Page 41 of 60



Page 42 of 60



Page 43 of 60



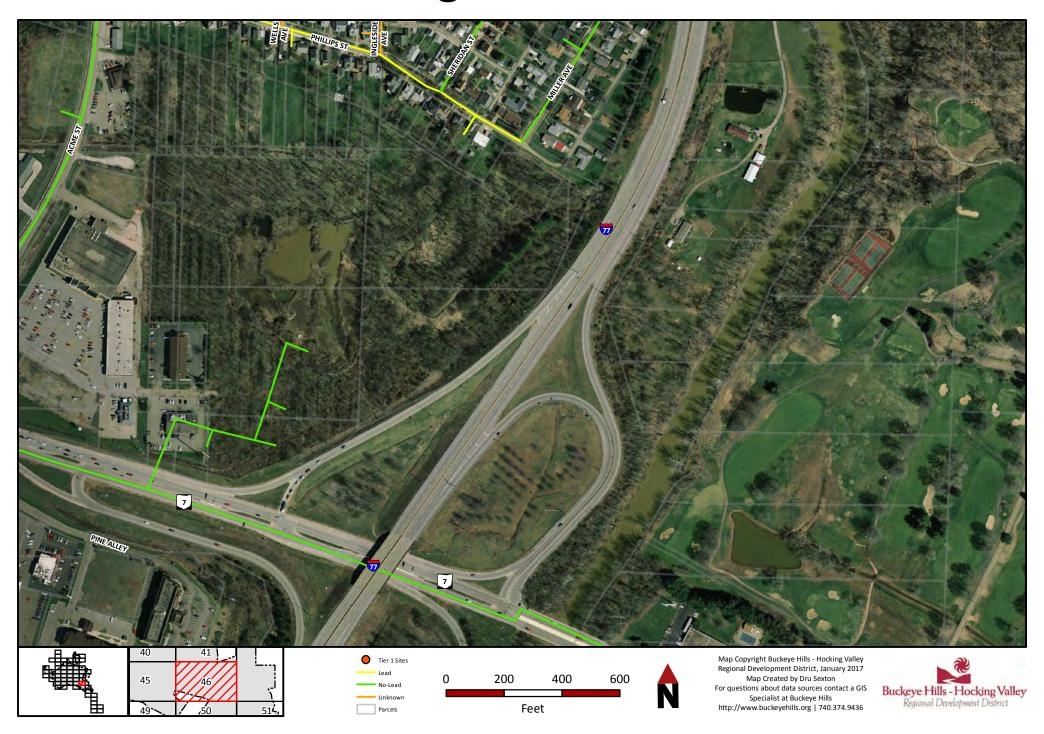
Page 44 of 60



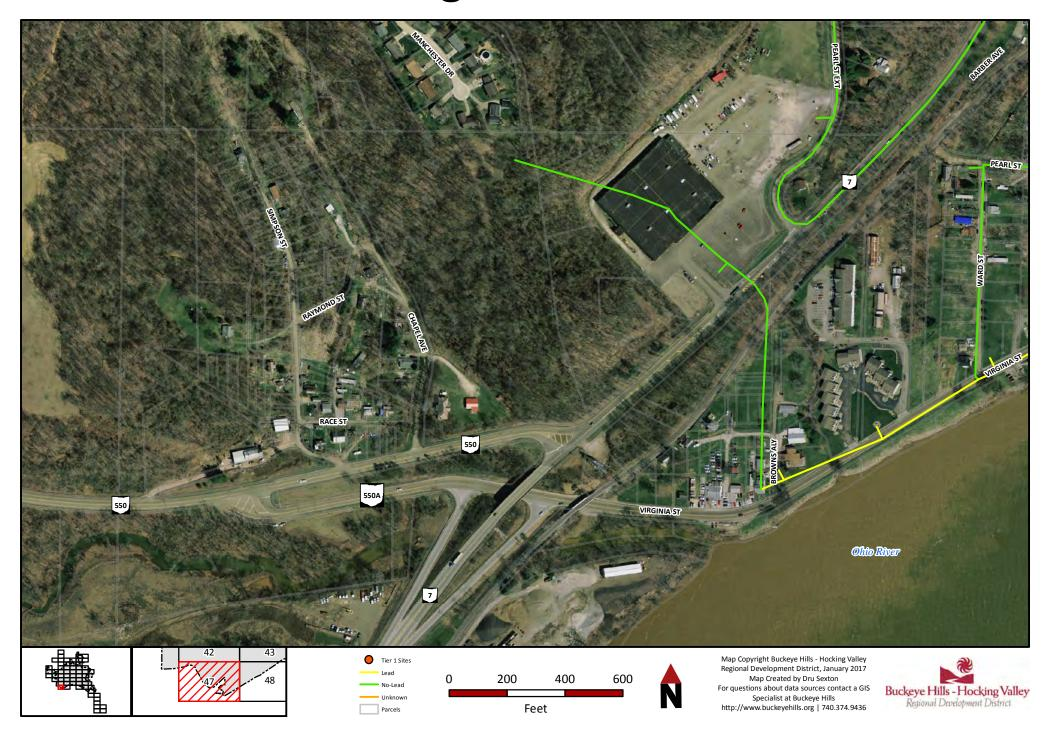
Page 45 of 60



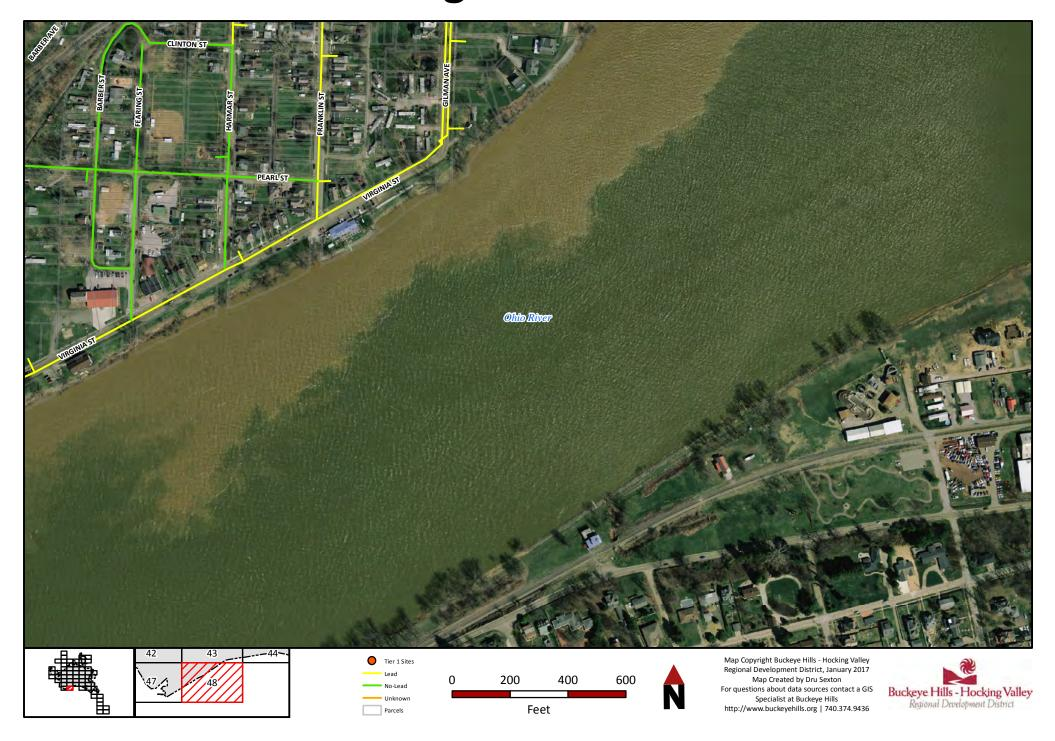
Page 46 of 60



Page 47 of 60



Page 48 of 60



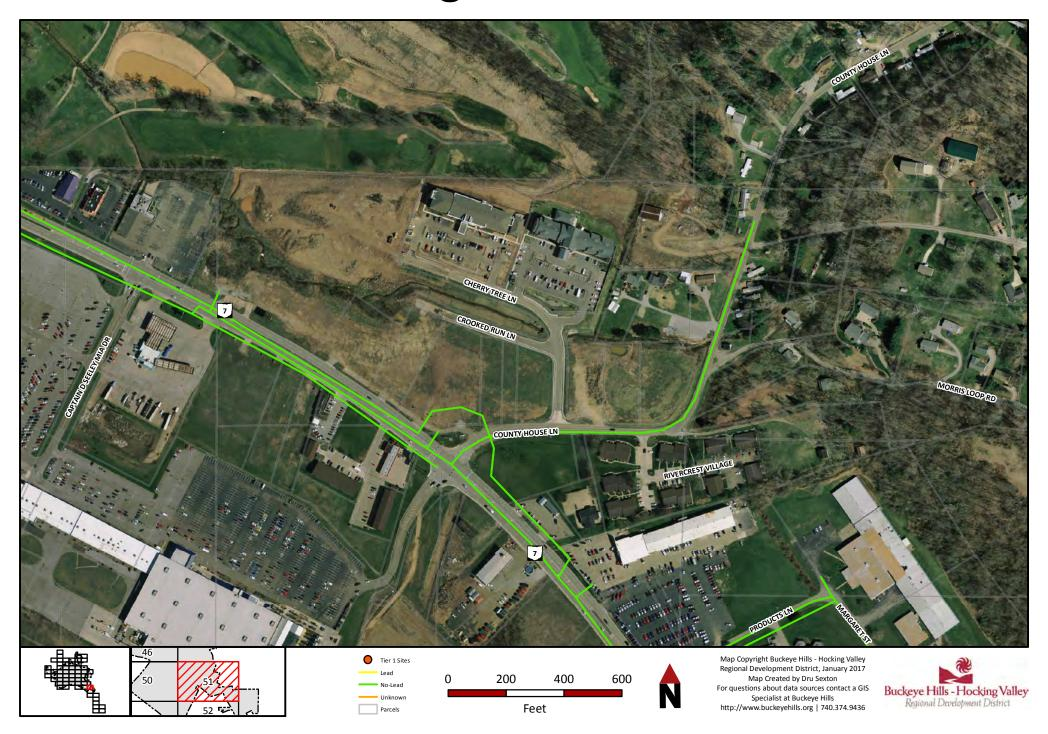
Page 49 of 60



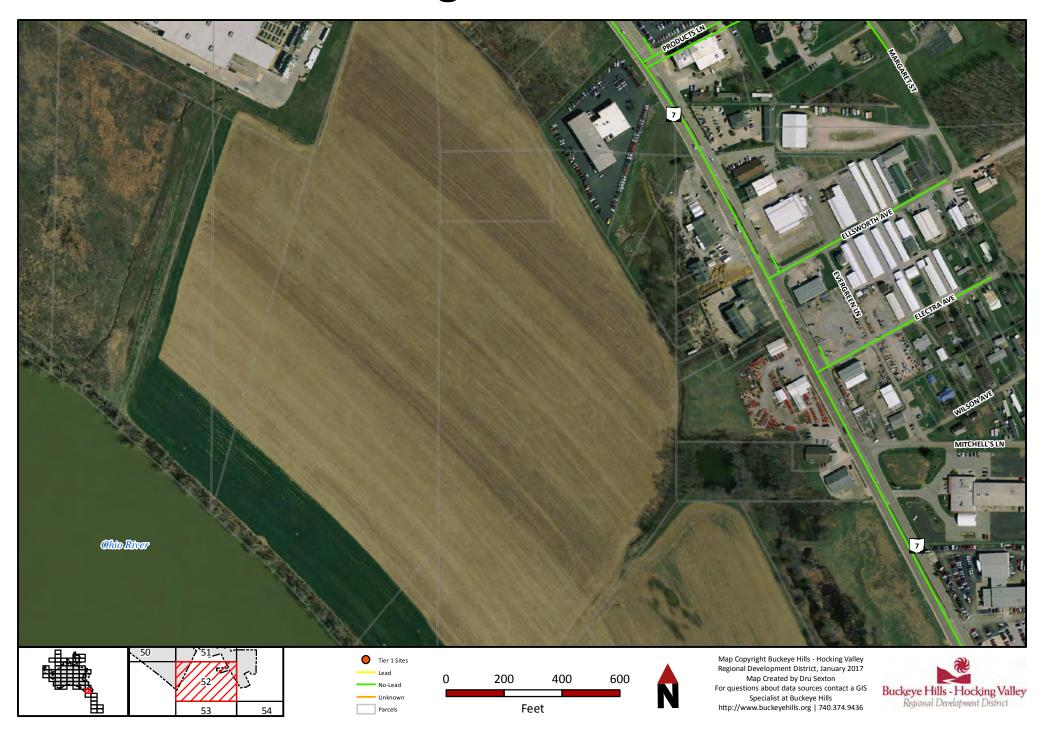
Page 50 of 60



Page 51 of 60



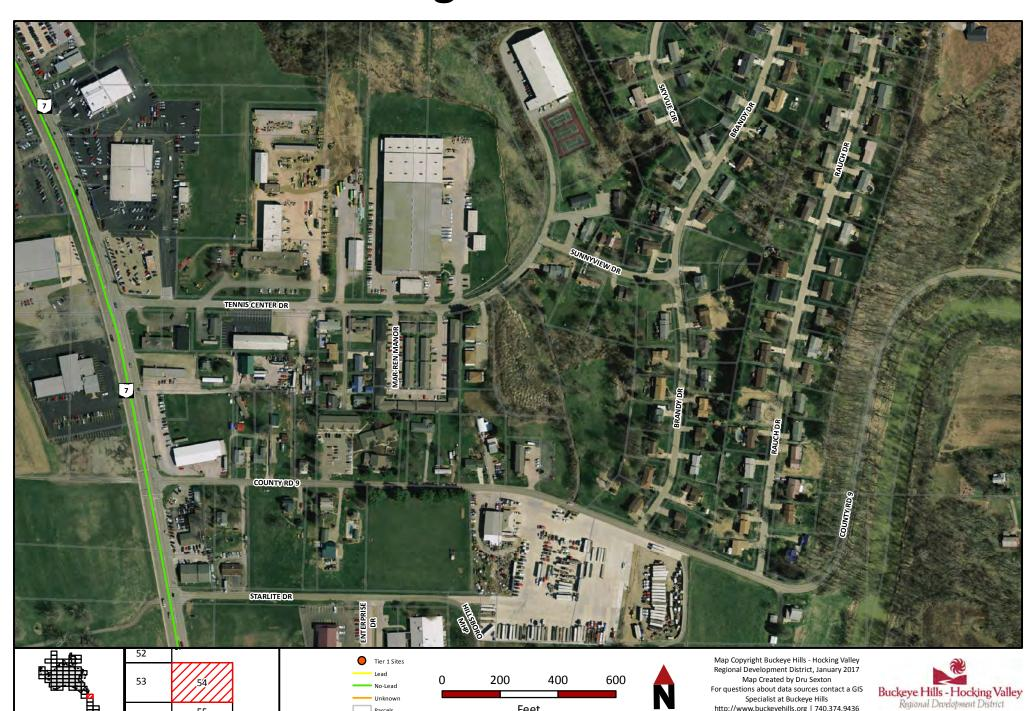
Page 52 of 60



Page 53 of 60



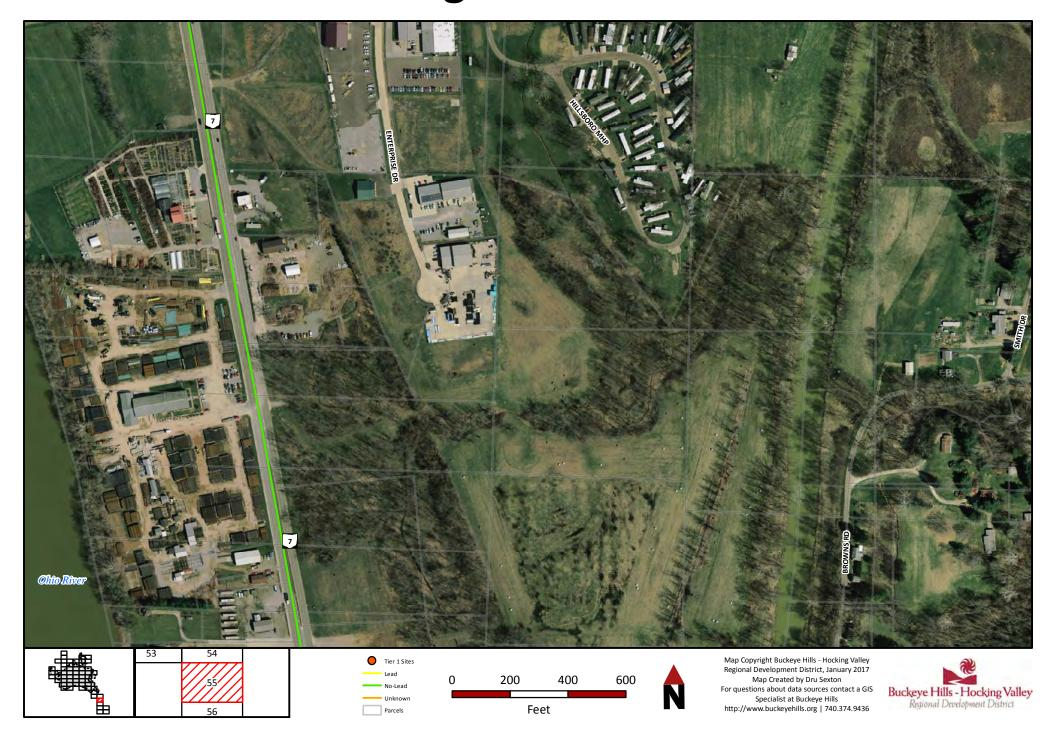
Page 54 of 60



Feet

http://www.buckeyehills.org | 740.374.9436

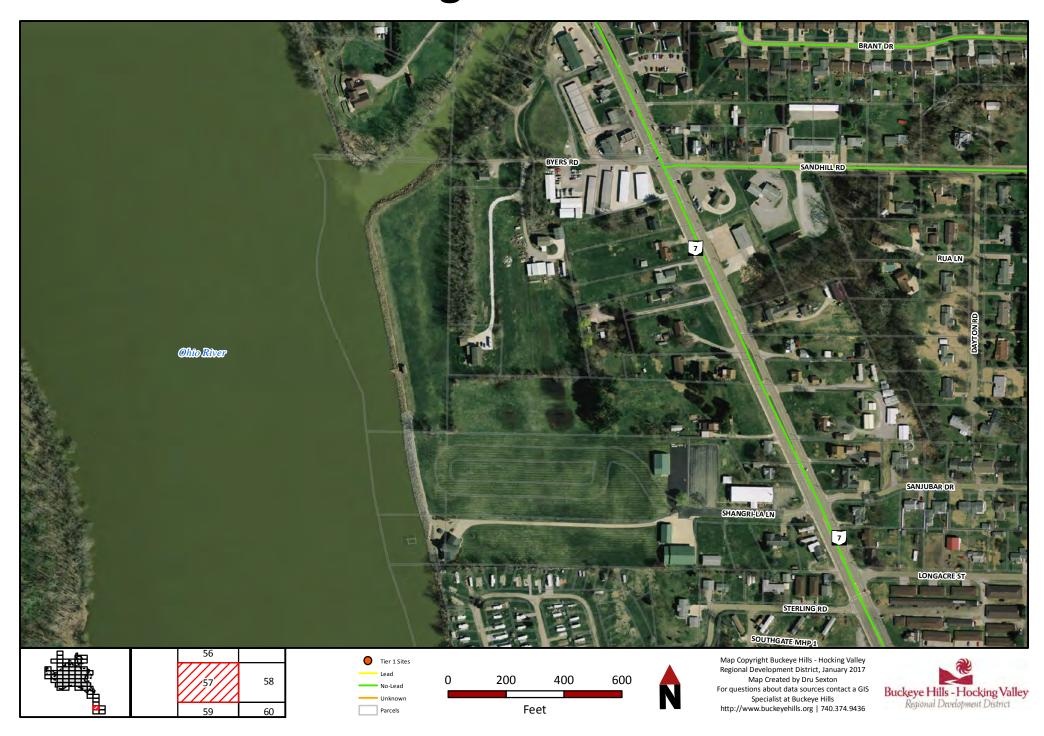
Page 55 of 60



Page 56 of 60



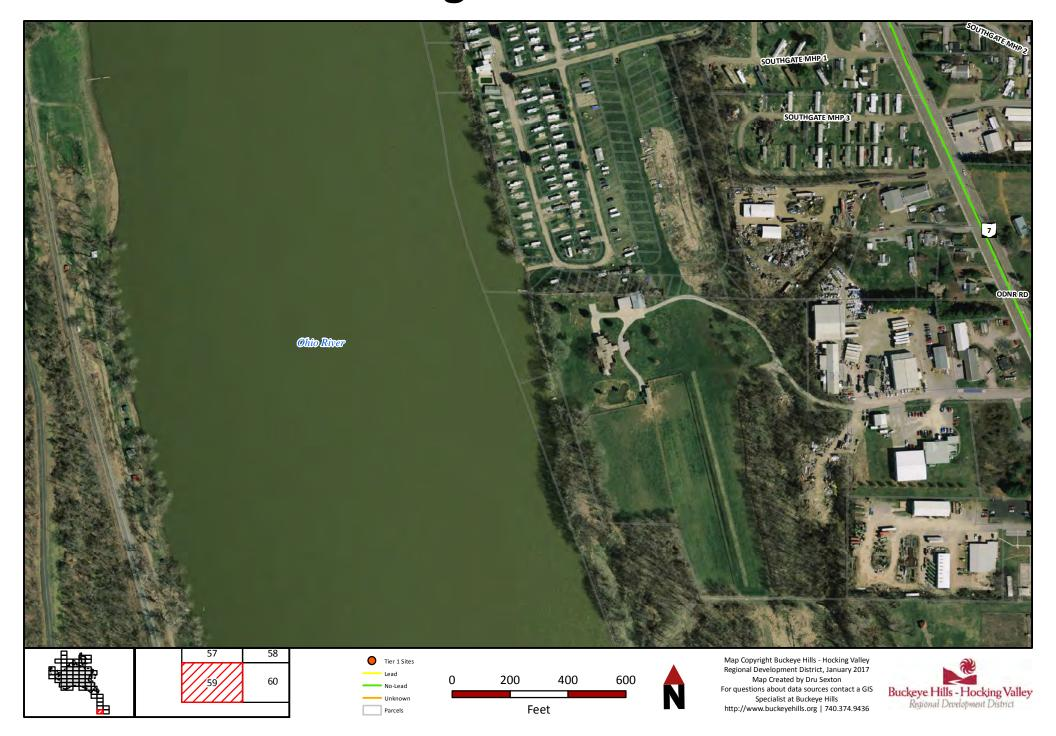
Page 57 of 60



Page 58 of 60



Page 59 of 60



Page 60 of 60

